# **BAHIA COPPER PROJECT**

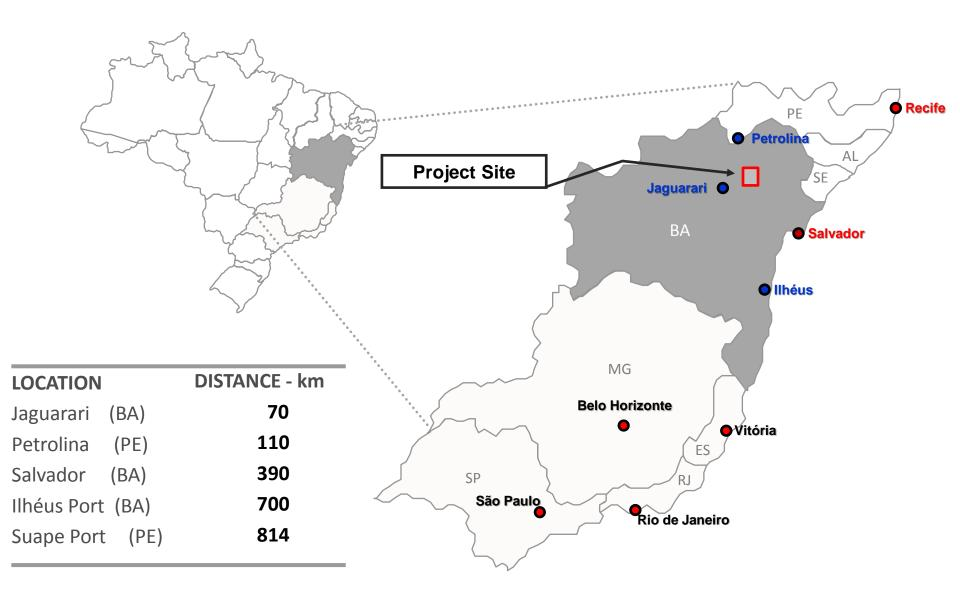




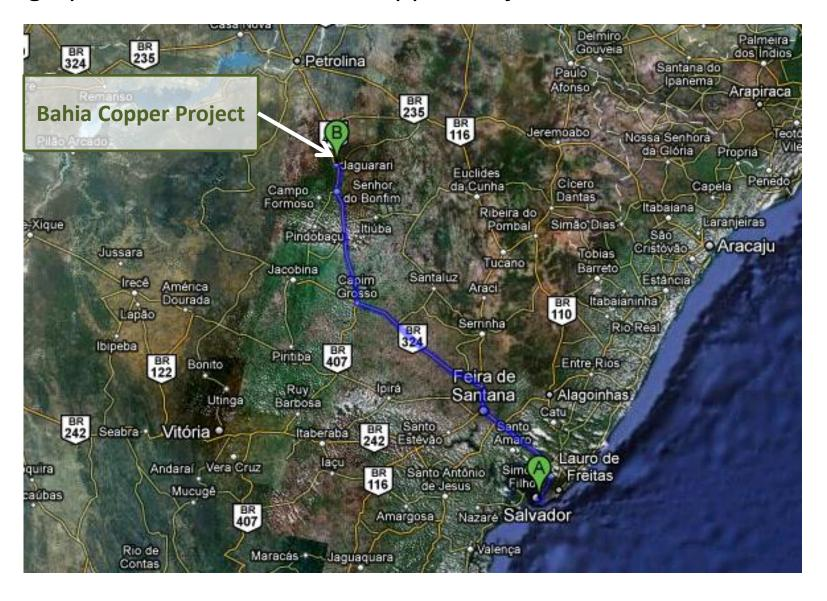
# Preliminary Evaluation of Copper Occurrence

Pilar District, Municipality of Jaguarari (Bahia State, Brazil)

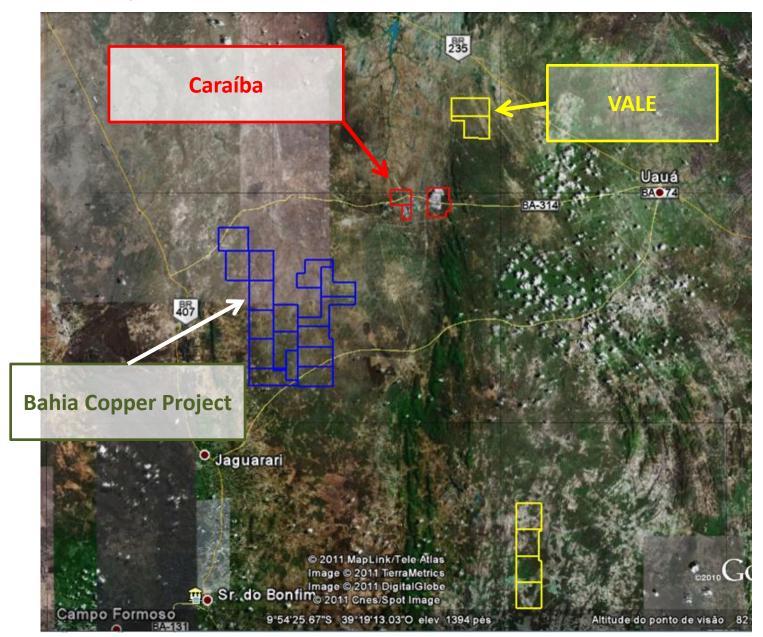
# Bahia Copper Project – Location and Logistics



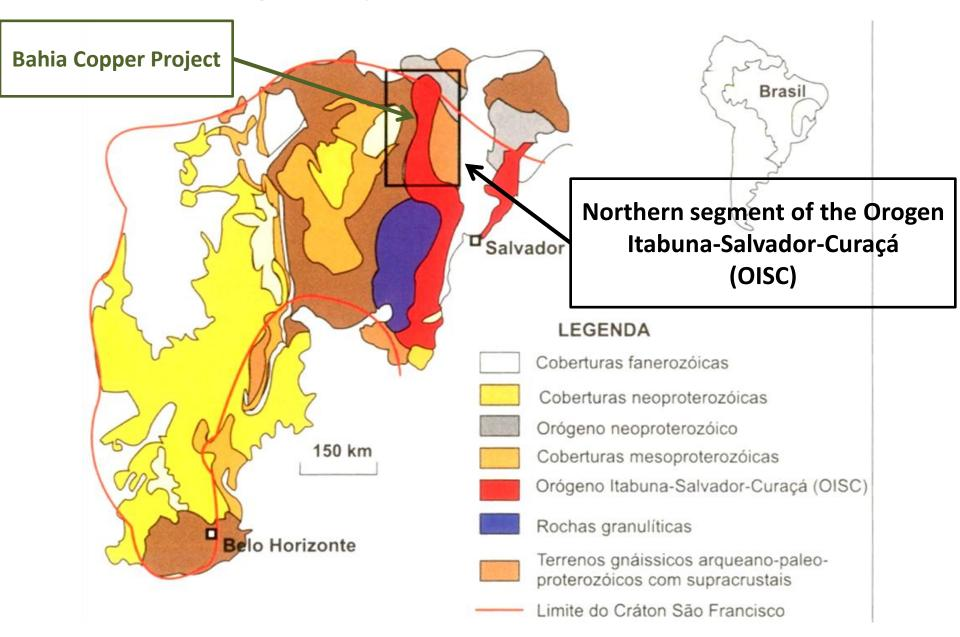
### Geographic Location of Bahia Copper Project



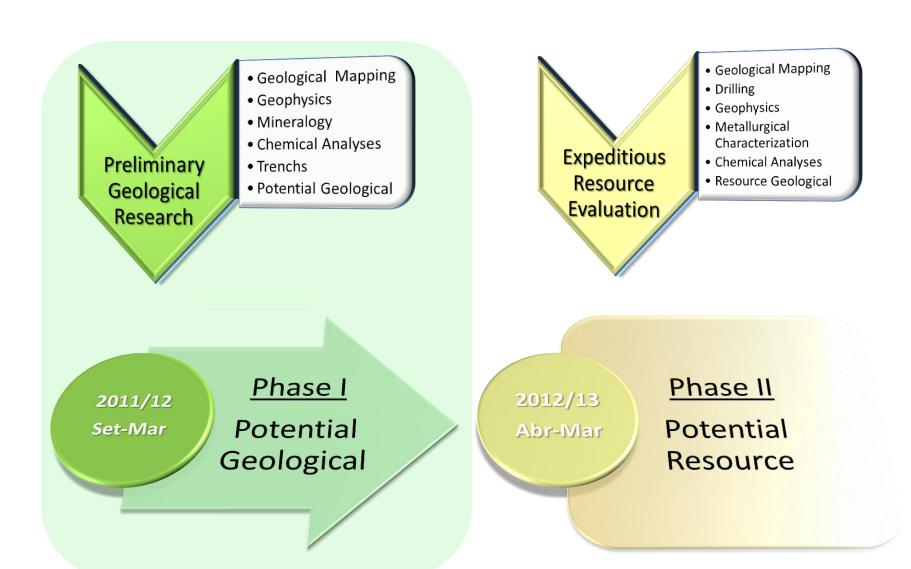
# Mineral Rights - Overview



# Schematic Geological Map of the São Francisco Craton



# **Project Development**



### **Concluding Remarks**

The potential occurrence of copper in the Bahia Copper Project has the following geological evidences:

- ✓ Presence of basic and ultrabasic rocks;
- ✓ Outcrops of sulphide mineralization and copper oxide (malachite and azurite);
- ✓ Shear zones associated with basic-ultrabasic rocks, and
- ✓ Rocks with low potassium concentration indicating the presence of ocean basins (OISC);
- ✓ Evidences of other metals such as chromium, gold, nickel and tungsten have not been verified in the field.